

THIS DRAWING CANNOT BE
COPIED OR REPRODUCED IN
ANY FORM OR USED FOR ANY
OTHER PURPOSE OTHER THAN
THAT ORIGINALLY INTENDED
WITHOUT THE WRITTEN
PERMISSION OF AT&L



Client

	Scales	1 : 5000	Drawn	ALS	Projec
			Designed	ALS	
	Grid	MGA	Checked	ММ	
	Height Datum	AHD	Approved	PW	_
					Title

LANE DUPLICATION
AND INTERSECTION
UPGRADE FOR
RIVER ST, BALLINA

GENERAL ARRANGEMENT PLAN

Sivil Engineers and Projec	i ivia
at&l	Lev No AB Tel Fa:
	14/14

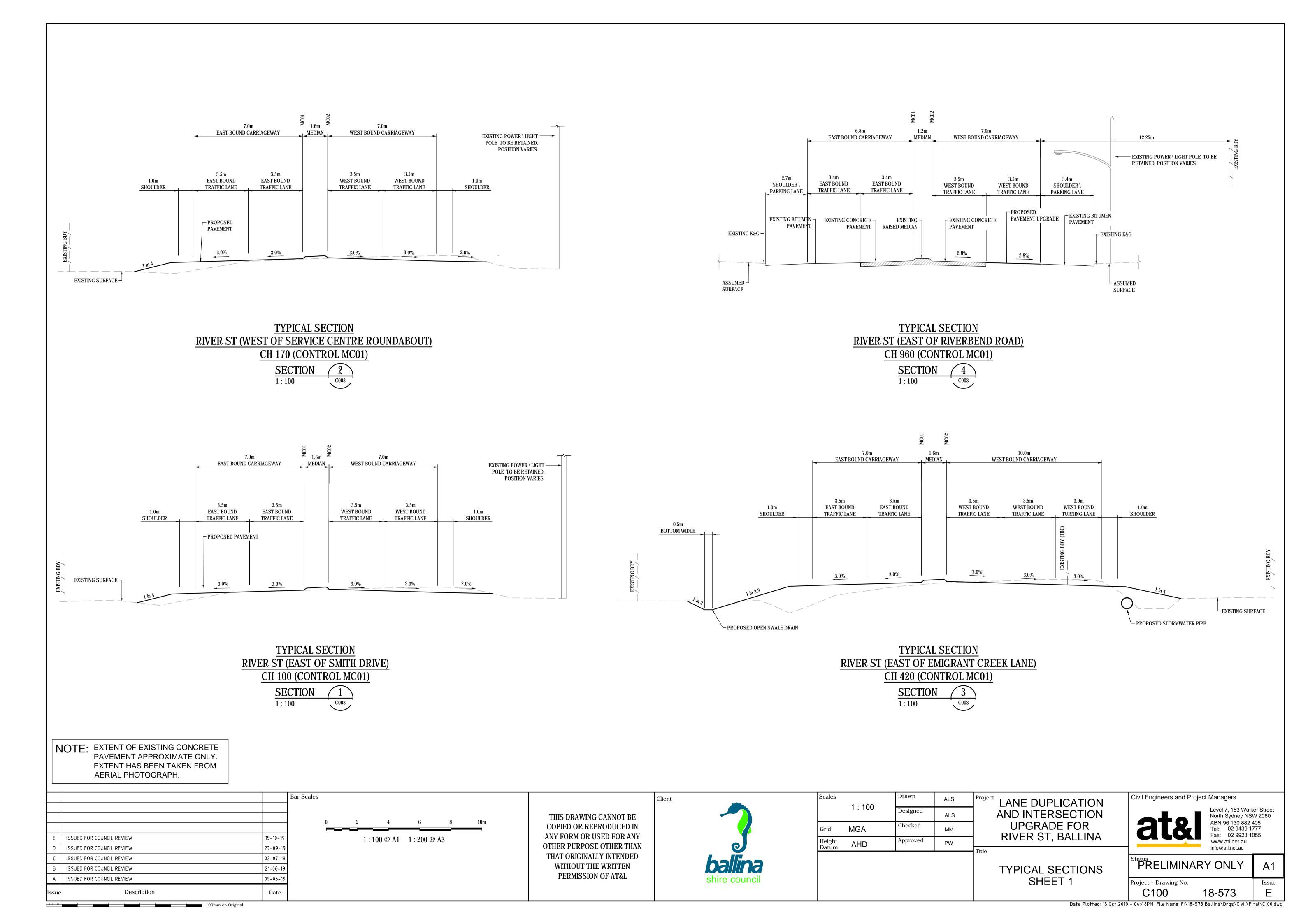
Level 7, 153 Walker Street North Sydney NSW 2060 ABN 96 130 882 405 Tel: 02 9439 1777 Fax: 02 9923 1055 www.atl.net.au info@atl.net.au

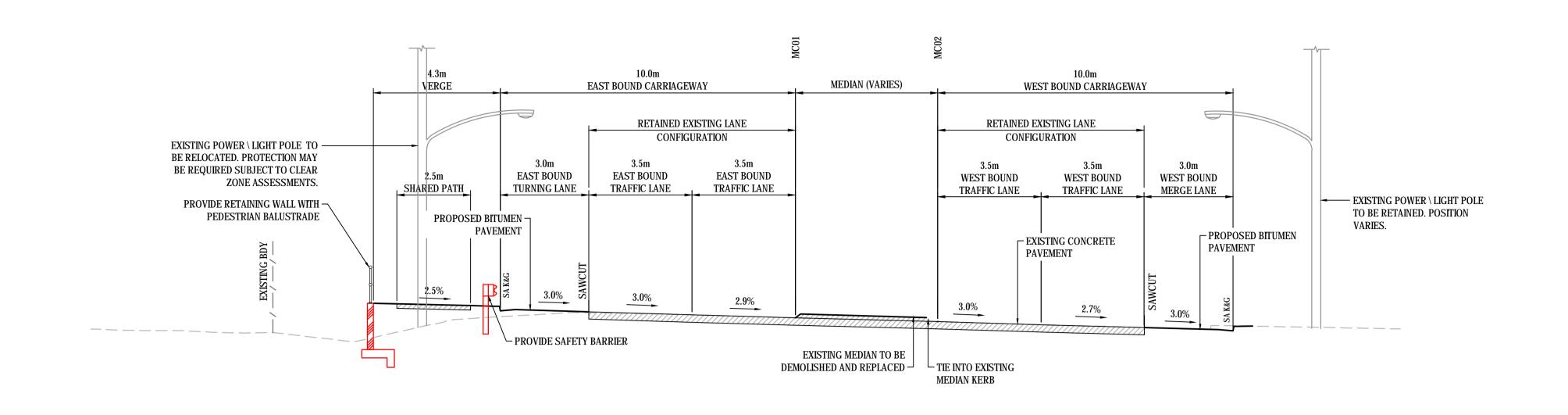
PRELIMINARY ONLY

Project - Drawing No.
C003 18-573

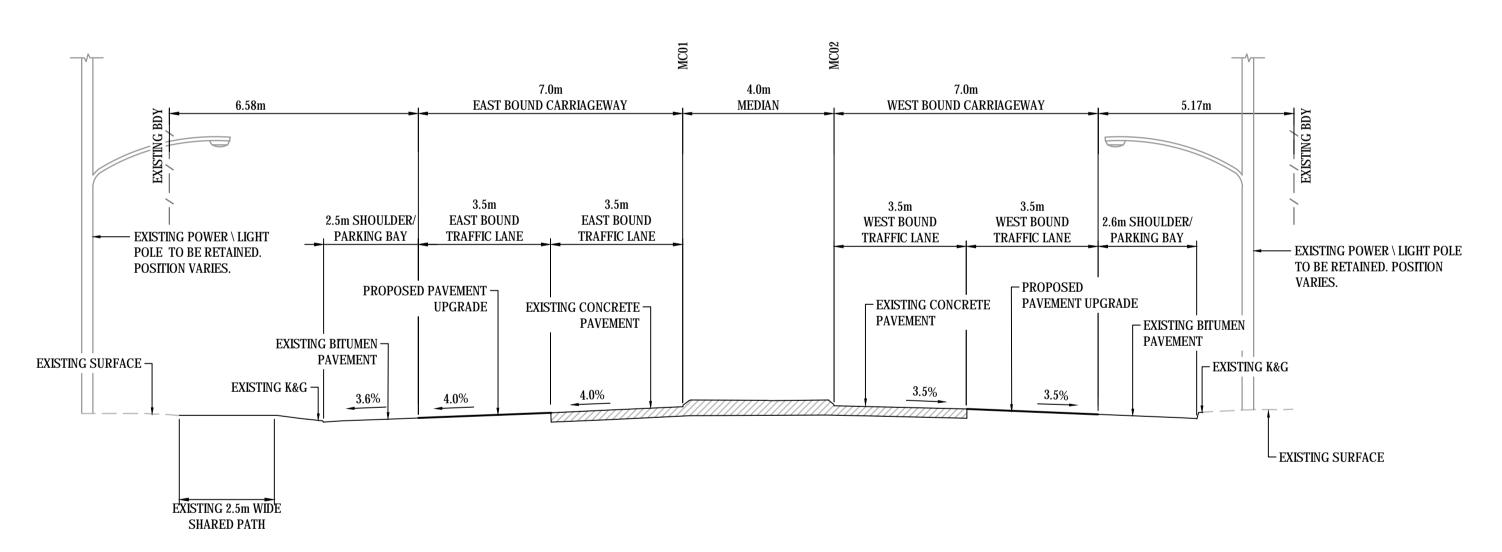
100mm on Original

Date Plotted: 15 Oct 2019 – 04:48PM File Name: F:\18-573 Ballina\Drgs\Civil\Final\C003.dwg





TYPICAL SECTION RIVER ST (EAST OF BARLOWS ROAD) CH 2180 (CONTROL MC01)



TYPICAL SECTION RIVER ST (EAST OF SUNSET AVENUE) CH 1580 (CONTROL MC01) **SECTION**

Client

NOTE: EXTENT OF EXISTING CONCRETE PAVEMENT APPROXIMATE ONLY.

EXTENT HAS BEEN TAKEN FROM AERIAL PHOTOGRAPH.

			В
Ε	ISSUED FOR COUNCIL REVIEW	15-10-19	
D	ISSUED FOR COUNCIL REVIEW	27-09-19	
C	ISSUED FOR COUNCIL REVIEW	02-07-19	
В	ISSUED FOR COUNCIL REVIEW	21-06-19	
Α	ISSUED FOR COUNCIL REVIEW	09-05-19	
Issue	Description	Date	

Bar Scales 1:100 @ A1 1:200 @ A3

THIS DRAWING CANNOT BE COPIED OR REPRODUCED IN ANY FORM OR USED FOR ANY OTHER PURPOSE OTHER THAN THAT ORIGINALLY INTENDED WITHOUT THE WRITTEN PERMISSION OF AT&L



Scales	1 : 100	Drawn	ALS	
		Designed	ALS	
Grid	MGA	Checked	ММ	
Height Datum	AHD	Approved	PW	

LANE DUPLICATION AND INTERSECTION **UPGRADE FOR**

Title

RIVER ST, BALLINA

TYPICAL SECTIONS

SHEET 2

Civil Engineers and Project Managers

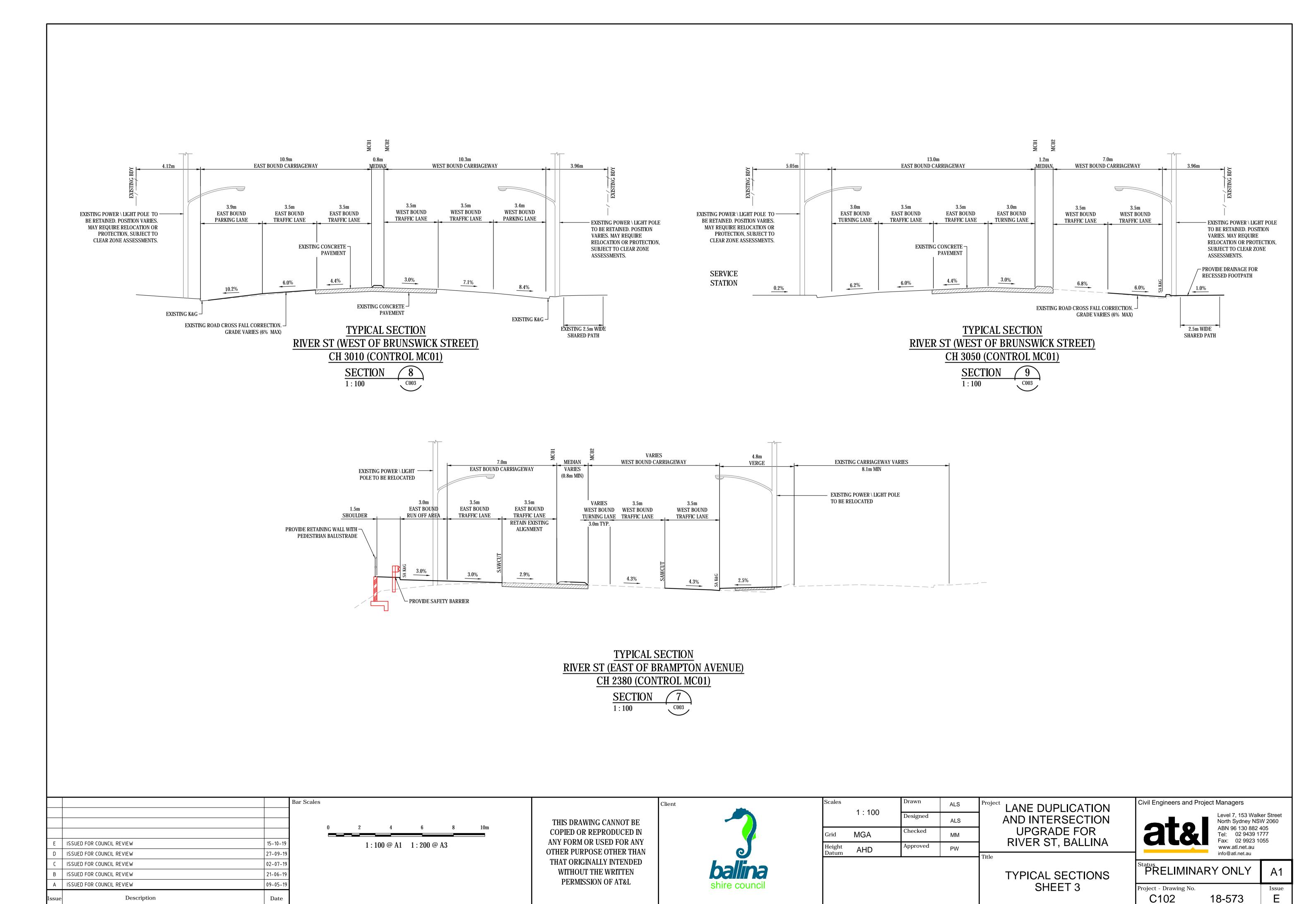
Level 7, 153 Walker Street North Sydney NSW 2060 ABN 96 130 882 405 Tel: 02 9439 1777 Fax: 02 9923 1055 www.atl.net.au

Issue

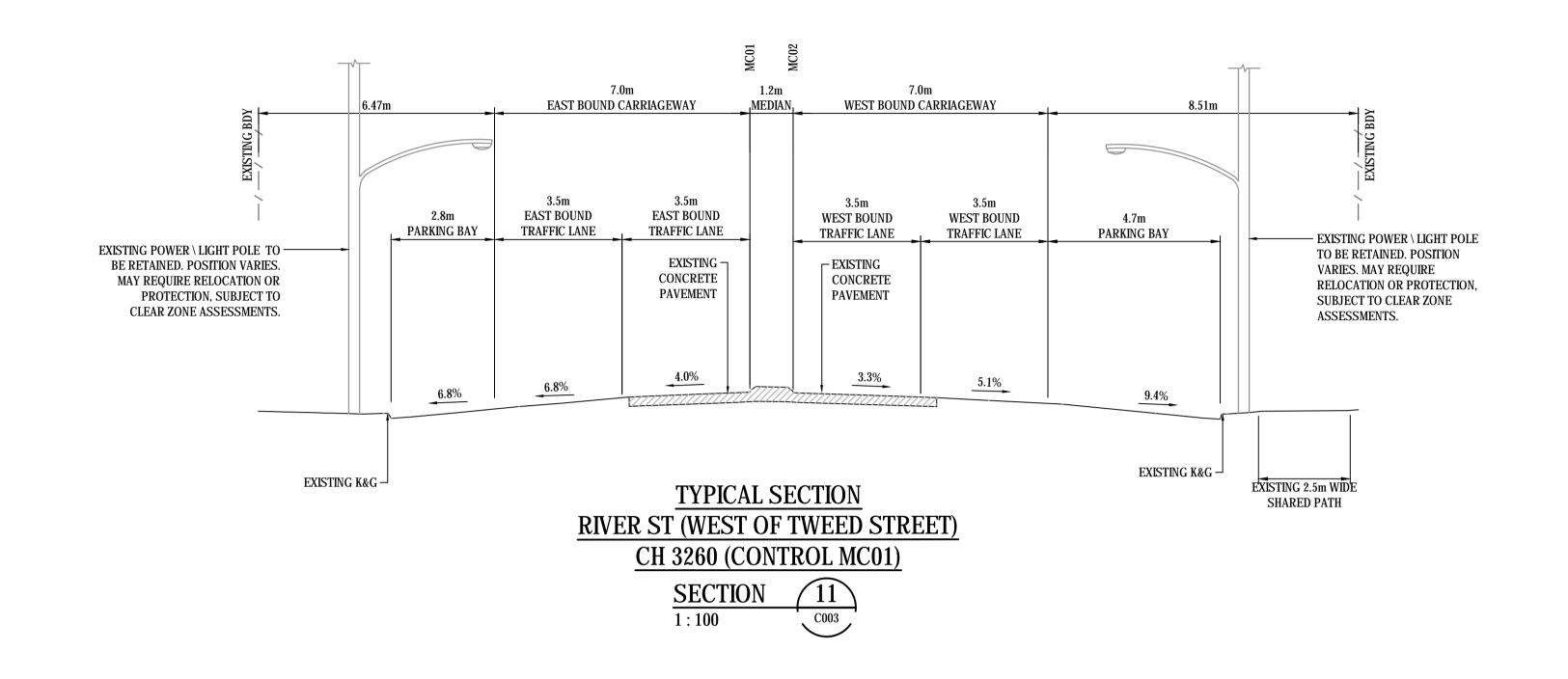
PRELIMINARY ONLY Project - Drawing No.

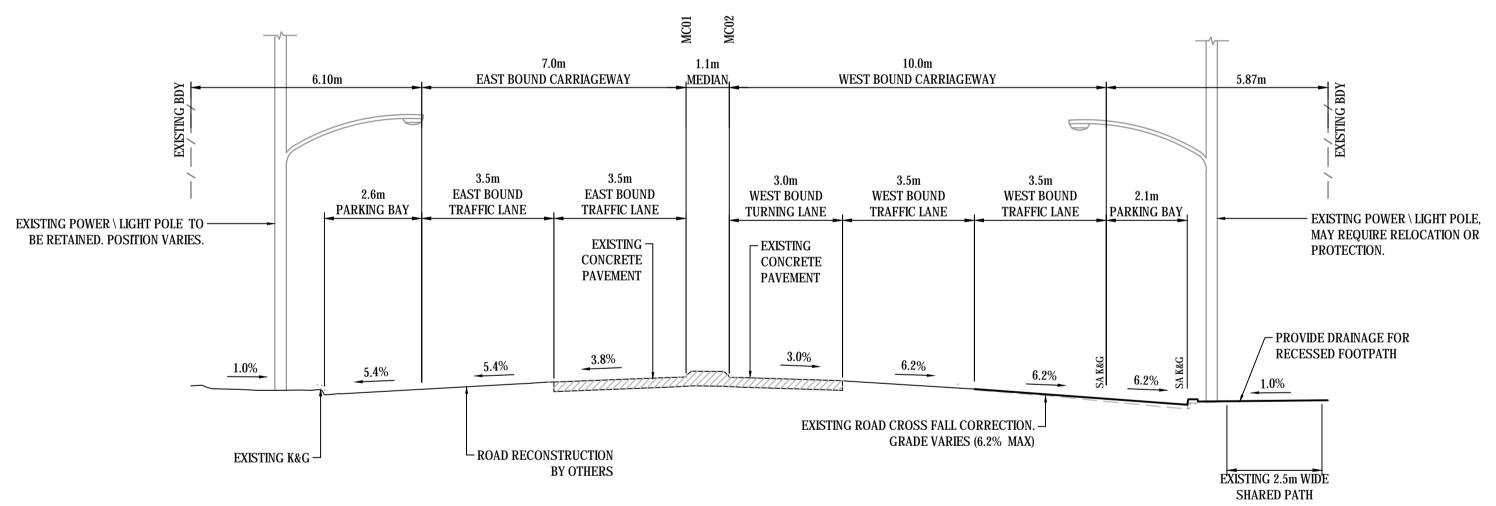
C101 18-573

Date Plotted: 15 Oct 2019 - 04:48PM File Name: F:\18-573 Ballina\Drgs\Civil\Final\C101.dwg



Date Plotted: 15 Oct 2019 – 04:49PM File Name: F:\18-573 Ballina\Drgs\Civil\Final\C102.dwg





TYPICAL SECTION RIVER ST (EAST OF BRUNSWICK STREET) CH 3130 (CONTROL MC01) SECTION 10

		Bar Scales			Scales	Drawn	Project	Civil Engineers and Project Managers
		Dai Scales	Client		1:100	ALS	LANE DUPLICATION	
		0 0 4 0 10	THIS DRAWING CANNOT BE			Designed ALS	AND INTERSECTION	Level 7, 153 Walker Street North Sydney NSW 2060
		0 2 4 6 8 10m	COPIED OR REPRODUCED IN		Grid MGA	Checked MM	UPGRADE FOR	ABN 96 130 882 405 Tel: 02 9439 1777
E ISSUED FOR COUNCIL REVIEW	15-10-19	1:100 @ A1 1:200 @ A3	ANY FORM OR USED FOR ANY		Height Datum AHD	Approved PW	RIVER ST, BALLINA	Fax: 02 9923 1055 www.atl.net.au
D ISSUED FOR COUNCIL REVIEW	27-09-19		OTHER PURPOSE OTHER THAN		Datum And	1 ***	Title	info@atl.net.au
C ISSUED FOR COUNCIL REVIEW	02-07-19		THAT ORIGINALLY INTENDED	hallina				Status
B ISSUED FOR COUNCIL REVIEW	21-06-19		WITHOUT THE WRITTEN	ballina			TYPICAL SECTIONS	PRELIMINARY ONLY A1
A ISSUED FOR COUNCIL REVIEW	09-05-19		PERMISSION OF AT&L	shire council			SHEET 4	Project - Drawing No. Issue
Issue Description	Date							C103 18-573 E

100mm on Original

Date Plotted: 15 Oct 2019 – 04:49PM File Name: F:\18-573 Ballina\Drgs\Civil\Final\C103.dwg

