
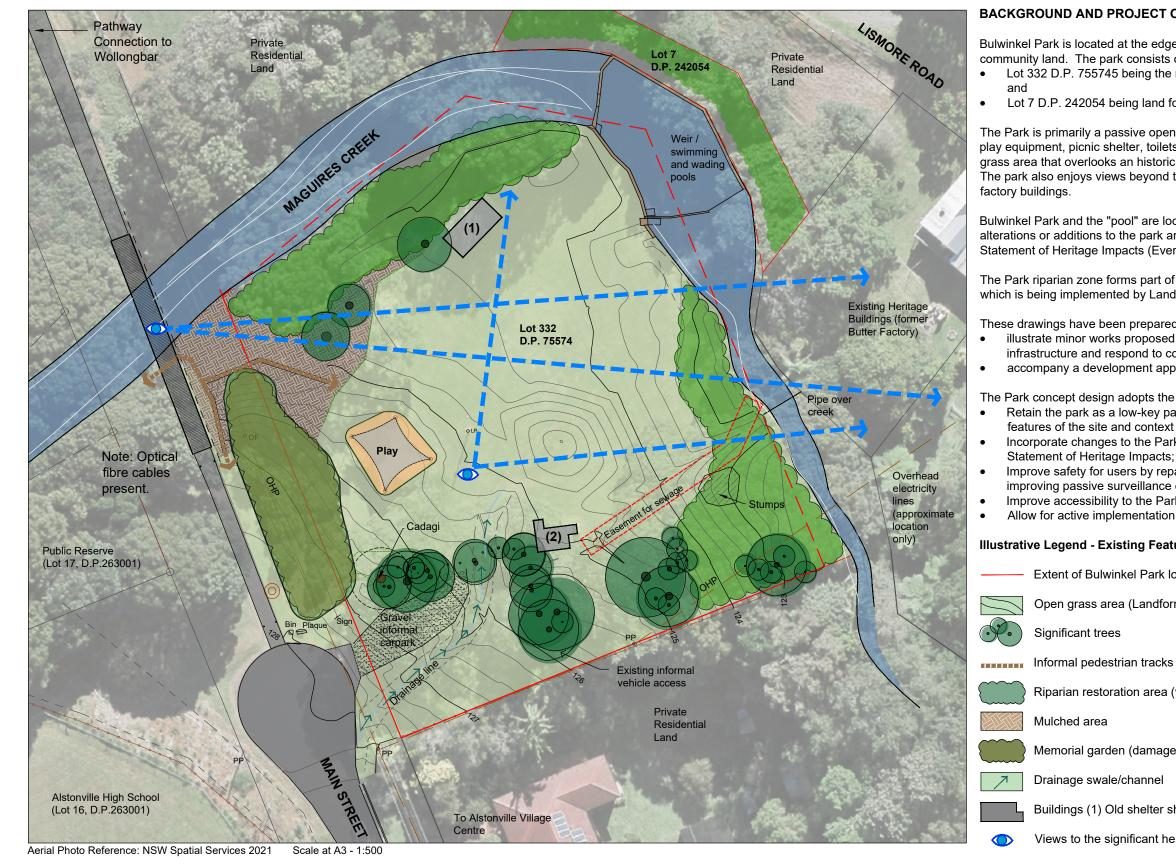
BALLINA SHIRE COUNCIL MINOR WORKS CONCEPT PLAN BULWINKEL PARK ALSTONVILLE

Issue Date 18 January 2022

ballina shir<u>e c</u>ouncil



BULWINKEL PARK _ MINOR WORKS CONCEPT PLAN



Important Note: The park boundary adjoining the creekline is subject to detailed cadastral investigations.



BULWINKEL PARK 'EXISTING FEATURES AND KEY PRINCIPLES'

BACKGROUND AND PROJECT OBJECTIVES

Bulwinkel Park is located at the edge of Alstonville village and is Ballina Shire owned community land. The park consists of 2 land parcels which straddle Maguires Creek: Lot 332 D.P. 755745 being the main part of the park used for public recreation,

Lot 7 D.P. 242054 being land for environmental protection.

The Park is primarily a passive open space area which contains a memorial garden, play equipment, picnic shelter, toilets, significant native trees and a large picturesque grass area that overlooks an historic weir and pool located inline on Maguires Creek. The park also enjoys views beyond the creekline to the historic butter / peanut

Bulwinkel Park and the "pool" are locally significant heritage items (I6) therefore any alterations or additions to the park are subject to the recommendations of a Statement of Heritage Impacts (Everick Heritage, Oct 2020).

The Park riparian zone forms part of an integrated creekline restoration strategy which is being implemented by LandCare and committed community volunteers.

These drawings have been prepared in consultation with community stakeholders to: illustrate minor works proposed in the park to improve safety, aging infrastructure and respond to community aspirations, and accompany a development application for the works.

The Park concept design adopts the following broad design principles:

Retain the park as a low-key passive open space where the heritage and natural features of the site and context are the key features;

Incorporate changes to the Park in accordance with the recommendations of the Statement of Heritage Impacts;

Improve safety for users by repairing or replacing aging infrastructure and improving passive surveillance opportunities;

Improve accessibility to the Park facilities for all;

Allow for active implementation of the Maguires Creek Restoration Plan.

Illustrative Legend - Existing Features

Extent of Bulwinkel Park lots

Open grass area (Landform - 0.25m and 1m contours shown)

Significant trees

Mulched area

Riparian restoration area (variable condition and height)

Memorial garden (damaged during December 2021 storms)

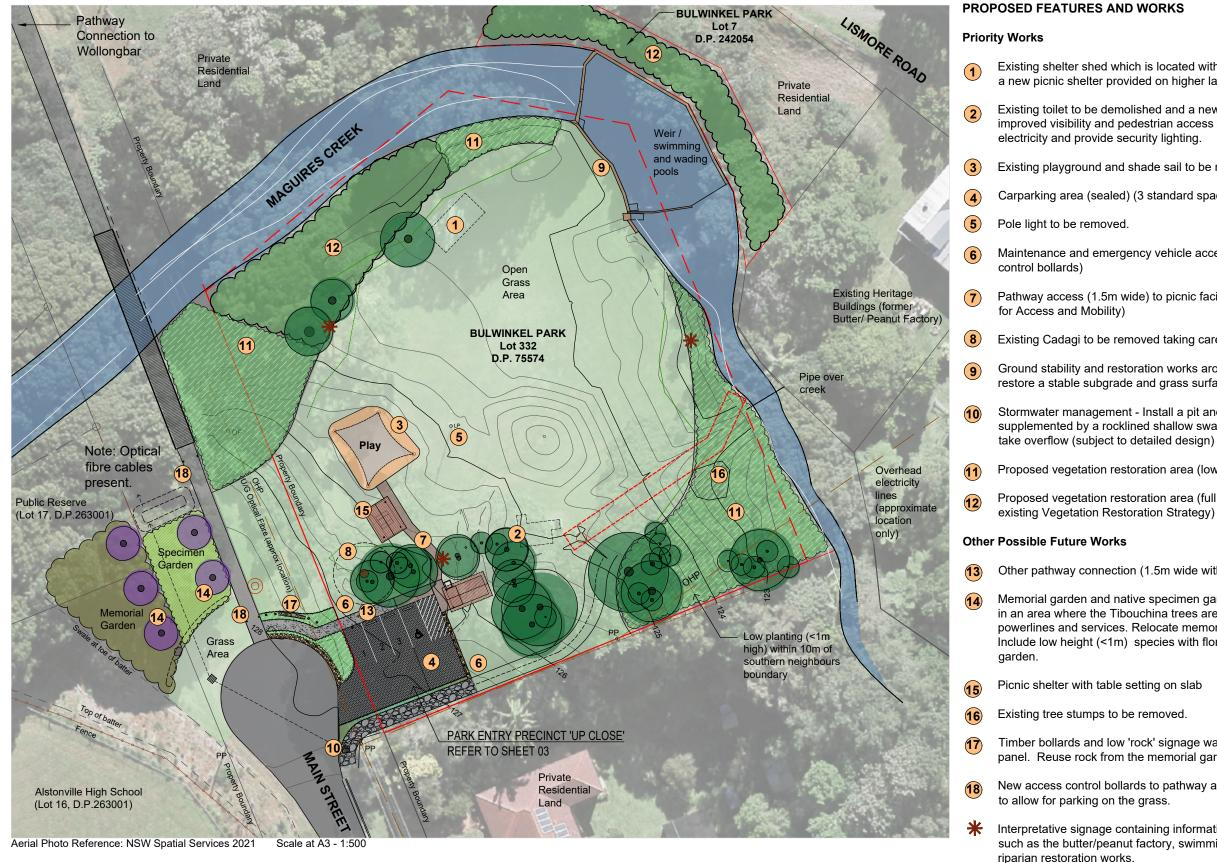
Drainage swale/channel

Buildings (1) Old shelter shed located within the flood zone (2) Toilet

Views to the significant heritage features

01

BULWINKEL PARK _ MINOR WORKS CONCEPT PLAN



Important Note: The park boundary adjoining the creekline is subject to detailed cadastral investigations.

Existing shelter shed which is located within the flood zone to be demolished and a new picnic shelter provided on higher land.

Existing toilet to be demolished and a new toilet installed in an area with improved visibility and pedestrian access to the carpark. Underground the

Existing playground and shade sail to be retained.

Carparking area (sealed) (3 standard spaces + 1 accessible space)

Maintenance and emergency vehicle access (with removable vehicle access

Pathway access (1.5m wide) to picnic facilities (compliant with AS1428 Design

Existing Cadagi to be removed taking care to protect adjoining native trees.

Ground stability and restoration works around edge of weir (to make safe and restore a stable subgrade and grass surface)

Stormwater management - Install a pit and litter trap to take high flows, supplemented by a rocklined shallow swale and shallow open grass swale to

Proposed vegetation restoration area (low plantings only to retain views)

Proposed vegetation restoration area (full height plantings in accordance with

Other pathway connection (1.5m wide with steeper grades)

Memorial garden and native specimen garden - Reconstructed memorial garden in an area where the Tibouchina trees are unconstrained by overhead powerlines and services. Relocate memorial rock with plaque to this garden. Include low height (<1m) species with floristic diversity within the specimen

Timber bollards and low 'rock' signage wall with 'Bulwinkel Park' name sign panel. Reuse rock from the memorial garden to construct signage wall.

New access control bollards to pathway and bridge. Grass mound moved north

Interpretative signage containing information about the park and nearby heritage such as the butter/peanut factory, swimming pool/weir, Maguires Creek and/ or

BULWINKEL PARK 'CONCEPT PLAN - OVERVIEW'

02

BULWINKEL PARK _ MINOR WORKS CONCEPT PLAN



Aerial Photo Reference: NSW Spatial Services 2021 Scale at A3 1:200 Contours represent the site levels at the time of survey. This is a conceptual plan only and is subject to detailed design. Design levels shown are approximate only.

BULWINKEL PARK PARK ENTRY PRECINCT - 'UP CLOSE'

TABLE SETTING

Type: Botton + Gardiner Urban Post Setting (AS1428.2 Compliant) Materials: Hardwood timber battens (class 1), polished aluminium frame, bolt down surface mounted.





Above: Table style Left: Proposed materials (timber and polished aluminium)

Type: Single unisex accessible toilet, similar to K9401 'Coastal' restroom with 90 degree rotated gable roof (AS1428 Compliant) General Materials: Colourbond custom-orb roof and internal and external

wall cladding with hardwood timber posts. Stainless steel internal fitout for key components. Security lighting and external electrical box.





Accessible pathway: Broom finished coloured concrete - CCS 'Lizard Skin' Other pathways: Broom finished standard concrete (grey cement). Other materials such as compacted aggregate or bitumen may be used for this path



BALLINA SHIRE COUNCIL

MINOR WORKS CONCEPT PLAN BULWINKEL PARK ALSTONVILLE



Ballina Shire Council 40 Cherry Street Ballina NSW 2478 p: 1300 864 444 | e: council@ballina.nsw.gov.au

ballina.nsw.gov.au