

### Roads Plan Community Information Session

held at Ballina Shire Council chambers 6 August 2019





## Ballina Shire Strategic Road Planning

- Part of the preparation process for the Section 94 roads contribution plan
- Commenced May 2000
- Version 2 adopted October 2002
- Version 2010 adopted February 2010
- Version 4.0 adopted
   September 2015
- Version 4.1 (current) adopted July 2018







### Role of Modelling

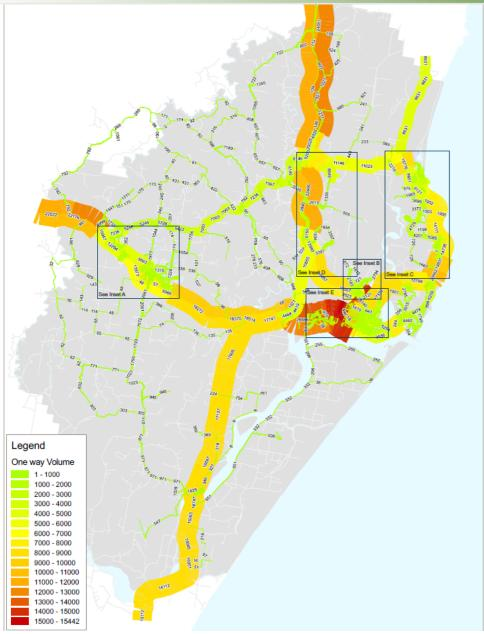
- Consultants engaged to model the traffic volumes generated in the future
- Based on approved and proposed land rezoning
- Latest model based on predicted population 2036
- Roads identified where modelled 2036 traffic will overload existing road capacity (around 18,000 vehicles per day on two lane road)











### Model Run 2036 Traffic on 2014 Network

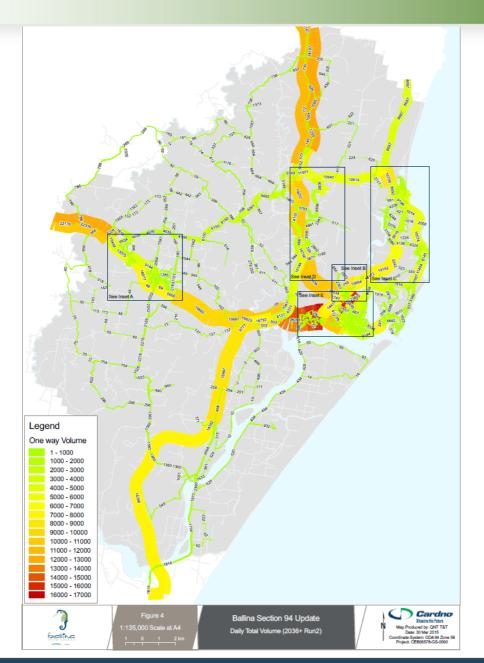












# Final 2036 Run on Improved Network















# Works items for the 2019/20 – 2022/23 period

Description 2019/20 2020/21 2021/22 2022/23 (\$) (\$) (\$)

#### e) Section 7.11 Roads Plan

Hutley Drive – Northern Extension 4,300,000

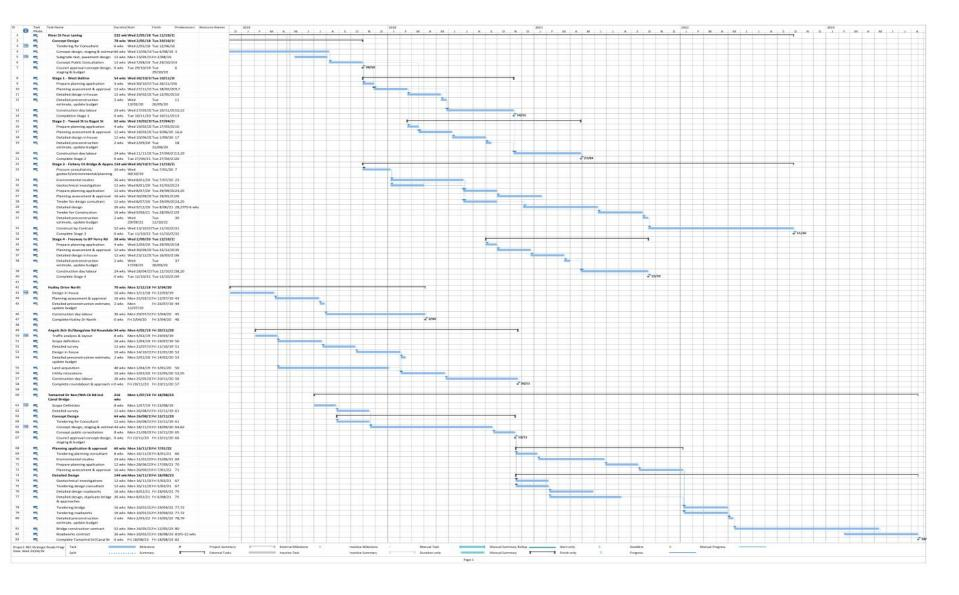
Angels Beach D've / Bangalow Road R'bout – Lane Extension	า 50,000	1,500,000		
River Street – Four Laning (Kerr Street to Interchange)	100,000	100,000	21,612,000	
Tamarind Drive – Four Laning (Kerr to North Creek Road)	200,000	100,000	100,000	13,091,000















# River Street Duplication Highway to Kerr Street

Consultants engaged 2018 to prepare:

- Concept Design
- Cost estimates based on Concept Design
- Recommended stages
- Schedule of preconstruction studies, reports and approvals required

Concept designs expected to be completed September 2019

- Proposed to publically exhibit concept designs October/November 2019
- Report to Council December 2019









THIS DRAWING CANNOT BE COPIED OR REPRODUCED IN ANY FORM OR USED FOR ANY OTHER PURPOSE OTHER THAN THAT ORIGINALLY INTENDED WITHOUT THE WRITTEN PERMISSION OF AT&L



cales	20112122	Drawn	ALS	Project LANE DUPLICATION
	1:5000	Designed ALS	AND INTERSECTION	
irid	MGA	Checked	MM	UPGRADE FOR
leight latum	AHD	Approved	PW	RIVER ST, BALLINA
				GENERAL ARRANGEMENT PLAN
				Date Picted 21.

PRELIMINARY ONLY		A1	
Project - Drawing N	Issue		
C003	18-573	В	



shire council







# River Street Duplication - Timing

- Likely to be four stages
- First stage could start mid 2020
- Last stages unlikely to be finished before late 2022 or 2023





## Bangalow Road Angels Beach Drive

- Bangalow Road to be four lanes Kerr street to Angels Beach Drive
- Four lanes to continue to Moon Street and Sheather Street
- Sheather Street to be connected to Angels Beach Drive
- Clark Street to be left in left out to Bangalow Road
- Construction scheduled 2020/21













# Tamarind Drive Duplication

- Kerr Street to past North Creek Road
- Concept design scheduled for preparation 2020
- Construction unlikely to commence before 2022





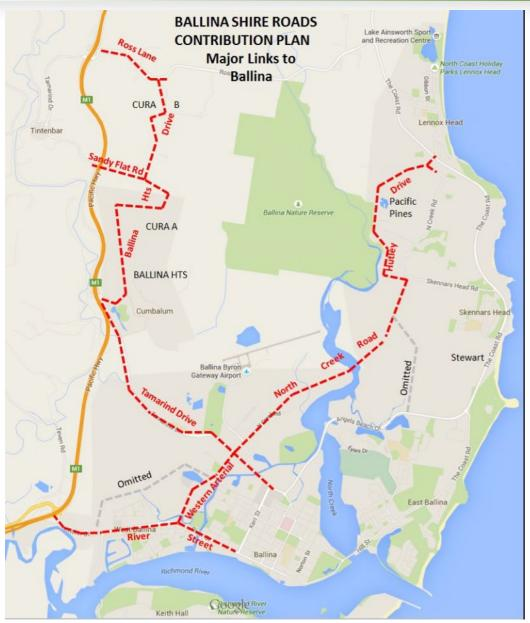












Major Links to Ballina included in **Improved Network Used** in Final 2036 Model Run







